# Falls Lake Chlorophyll Insight for the 2016 NC Water Quality Assessment

Lake Water Quality Data 2010, 2011, 2012, 2013, 2014 5 year window



#### COMPARE

2014 Integrated Report – 305(b) & 303(d) Predictions for the 2016 Integrated Report

Chlorophyll results from Lake Monitoring 2010, 2011, 2012, 2013, 2014 541 chlorophyll observations

## **Assessment Categories**

**Meeting criteria Inconclusive or No Data Exceeding Criteria** 303(d) List

### 2014 assessment categories

- 1b-supporting standard and management strategy in place.
- 3b1->10% exceeded standard <90% statistical confidence management strategy in place
- 4b- exceeding standard w/ 90% conf.
   management strategy in place

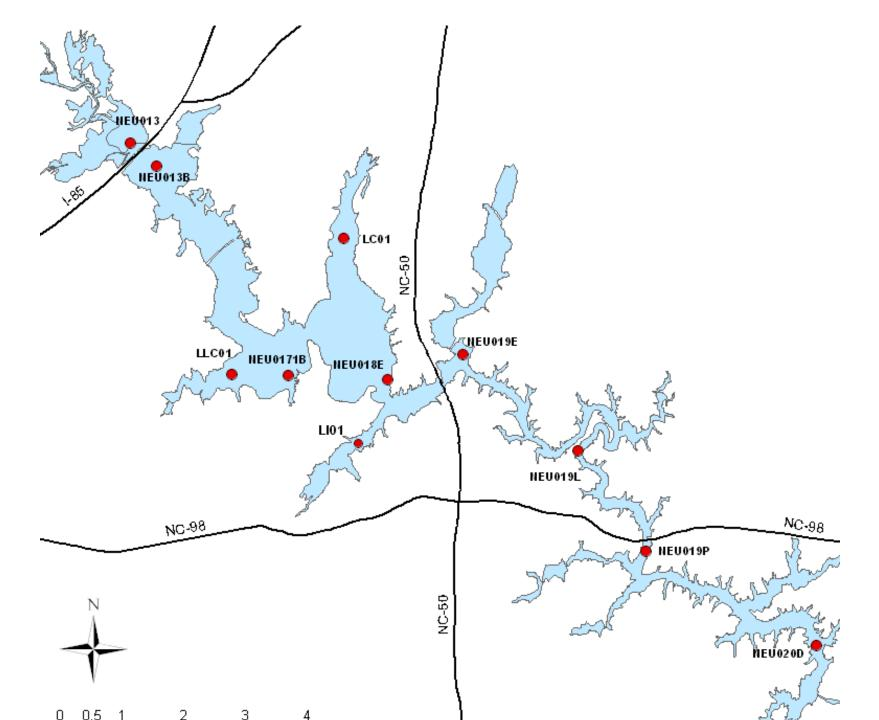
### 2014 Falls Lake IR segments

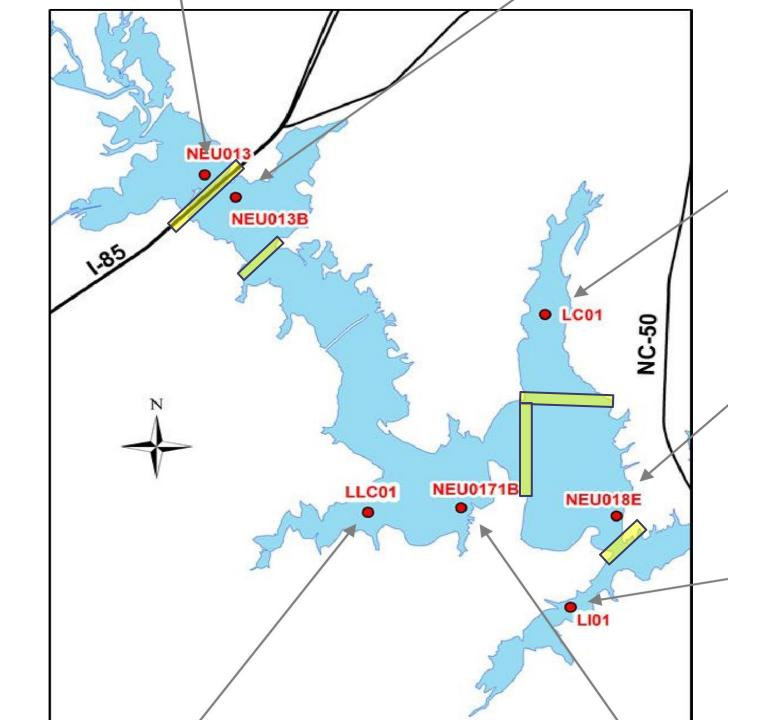
- from source to I-85 Bridge (1)
- from I-85 Bridge to Panther Creek (1)
- fr Panther Cr Arm to Ledge Cr Arm (2)
- Ledge Creek Arm (1)
- fr Ledge Cr Arm to Lick Creek Arm (1)
- from Lick Creek Arm to Falls Dam (5)

#### So, How Do you want it?

The Crystal Ball Mumbo Jumbo or Statistical Probability?







Ledge Creek Arm 2010-2014

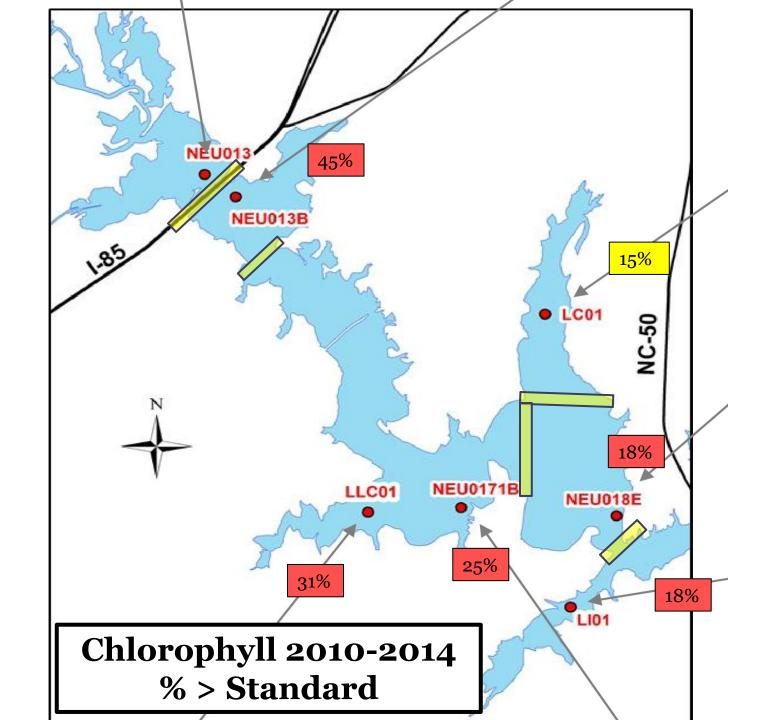
	#obs	<b>#&gt;40</b>	<u>%&gt; 40</u>
2010	8	O	0%
2011	11	1	9%
2012	12	1	8%
2013	11	5	45%
2014	12	1	9%
<b>Total</b>	<b>54</b>	8	<b>15%</b>

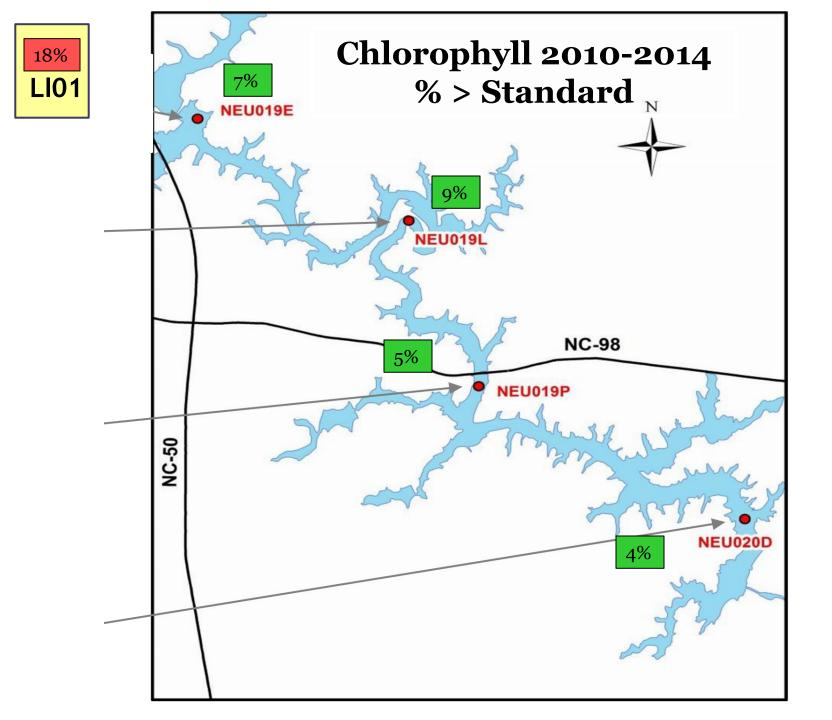
83% Statistical Confidence NEULC01 2016? Category 3b1 Change from 1b

Falls Lake fr Ledge Cr to Lick Cr 2010-2014

	#obs	<b>#&gt;40</b>	<u>%&gt; 40</u>
2010	8	O	0%
2011	12	1	8%
2012	12	3	25%
2013	12	3	25%
2014	12	3	25%
<b>Total</b>	<b>56</b>	10	<b>18%</b>

95% Statistical Confidence NEU018E 2016? Category 4b change from 3b1





#### Falls Lake ratings

- to I-85 Bridge 1
- I-85 Bridge to Panther Cr 1
- Panther Cr to Ledge Cr 2
- Ledge Creek Arm 1
- Ledge Cr to Lick Creek 1
- Lick Creek Arm to Dam 5

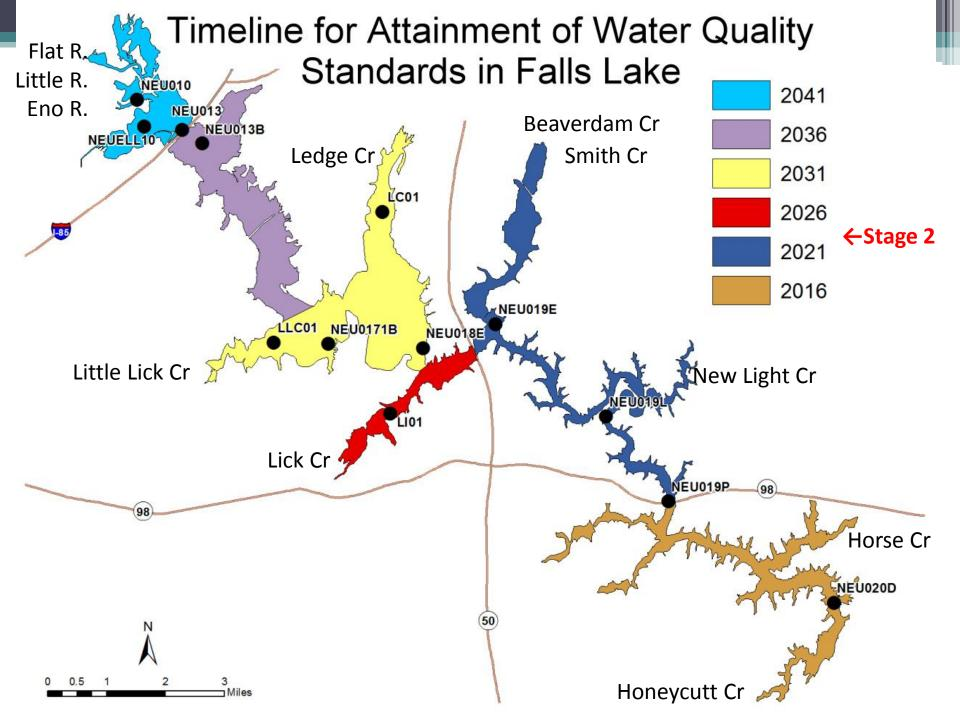
#### **2014 2016** ?

- 4b 4b
- 4b 4b
- 4b 4b
- 1b 3b1
- 3b1 4b
- 1b 1b

#### Falls Attainment of Nutrient Related Standards

- 2016 Downstream of Highway NC-98
  2021 Lower Falls Reservoir (Downstream NC-50)
  2022 Stage II Additional Controls Begin
  2026 Lick Creek Arm
  2031 Ledge and Little Lick Creek
  2036 Downstream of Interstate 85
- 2041 Attainment throughout Falls Reservoir

Sustained maintenance
Two consecutive use support assessments
Use Support - every two years with a 5 year data
window



# Rules: Sustained maintenance Two consecutive use support assessments

- IR Lick Creek Arm to the DAM
  - Category 1b 2014 Assessment
  - Category 1b 2016 Assessment ?
- Falls Rules Segments are not the same as IR

### 2016 uncertainty

- Listing method changes
- Segment changes

Lick Cr 18% >std. 93% conf.

- **EMC Approvals**
- Rule changes
- **► EPA Guidance changes**
- ✓ Data will not change unless...

